
# Norwich sightseer



## bus times

buses run daily from 24 May to 20 September 2025

				Market 1	
🛕 Castle Meadow depart	1000 1100		00		1600
B Norwich Bus Station Stand Q	1005 1105	minutes	05		1605
Cleveland Road	1012 1112	nin	12		1612
D St Peter's Street Guildhall	1020 1120	se I	20		1620
Westwick Street	1028 1128	t the	28		1628
St Andrew's Street	1030 1130	<b>hour</b> at these	30	until	1630
© Prince of Wales Rd Rail Stn €	1034 1134	hod	34	ä	1634
Riverside Road Bishop Bridge	1037 1137	rery	37		1637
Whitefriars	1040 1140	then <b>every</b>	40		1640
<b>J</b> Fishergate	1043 1143		43		1643
K Tombland for Cathedral	1047 1147	and	47		1647
A Castle Meadow arrive	1050 1150		50		1650



at any of the stops above

If you're on board then simply ring the bell and then please stay seated until the bus has stopped.


And if you're waiting to get on, please **signal clearly** to the driver so they will know to stop and pick you up.



until **20 September** 

Our sightseer bus has two different commentaries that will be played on alternate journeys during the day.





hop on hop off all day

age 5-19 & concessions £8

up to 5 people max 2 adults group £30

**buy tickets** 

on the **First Bus App** 

on the bus

at the First Bus Travel Shop on Castle Meadow

your ticket also allows unlimited travel on all buses inside our Norwich Inner Zone for the day - you'll find full details on our website

# Download the First Bus app





live bus tracking seat availability easy ticketing

all in one place







firstbus.co.uk/easterncounties







Please note that sometimes, especially when the weather is bad, regular buses may be used instead of open-toppers.

The following are sourced from Flickr.com and used under the Creative Commons (CC) Licence: @Alex Liivet (City Hall Lion); @Robert Scarth (Edith Cavell);



e're really proud of our fine city and so we'd love to help you to see it from a rather special viewpoint, with a fabulous

scenic cruise aboard an open top bus.

Enjoy a relaxing circular ride around all the best sights of the historic 'City of Stories' or hop-off at any of the stops shown on the map to explore on foot before catching another bus later in the day.





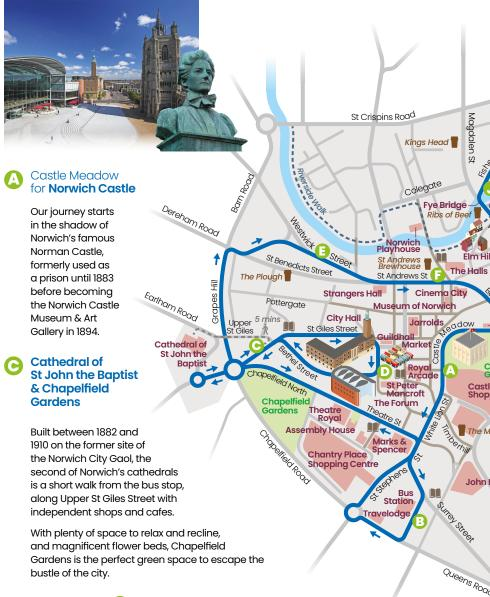
And because we know

Norwich is such a
fascinating place,
you'll be able to enjoy
an entertaining
and informative
commentary whilst we
show you around.



Buses run hourly from 1000 to 1600, seven days a week.

You'll find a full timetable on the other side of this leaflet.



City Hall, Guildhall & Norwich Market

Our stop outside the art deco frontage of Norwich's iconic city hall provides a fabulous view across the famous market, held here for over 900 years, to the castle. Alongside sits the Guildhall dating from the early 15th century which is England's largest and most elaborate provincial medieval city hall and was the centre of city government until 1938.

Westwick Street or St Andrew's Street for **Norwich Lanes** 

> A short stroll along St Margaret's Alley leads to Norwich's famous lanes, with their host of independent shops, pubs, cafes and restaurants. While exploring, why not stroll along to our next stop to get back on the bus.

Norwich Puppet

The Close

Rose Lane

Dragon

The Shoebox Experience

Castle Museum

Castle Quarter

The Murderers

**Shopping Centre** 

Cow Tower

Bishopgate

Ferry Lane

Compleat Analer

Riverside

Bishop Bridge

Red Lion

Thorpe Road

Norwich rail station

Riverside

Retail

Retail

Park

Coach & Horses

Morrisons

Norwich City

Football Club

Norwich Book Bench Trail

> Norwich is home to no less than eight beautifully designed book benches, celebrating its UNESCO City of Literature status.

# Tombland for Norwich Cathedral

Mousehold Heath

Ketts Hill

Taking its name from two Old English words meaning 'open ground',
Tombland is the original centre of
Norwich prior to the arrival of the
Normans in 1066. From here, wander
past the statue of Edith Cavell and
through the Erpingham Gate to the
Norman Cathedral, construction
of which began in 1096.
Meanwhile, the

historic Cathedral
Close is a
haven of
peace and
tranquility
just a few
feet from
the bustle
of the city.

Fishergate

The nearest stop to both the former Port of Norwich, located along the Quayside, and Elm Hill - the most complete medieval street in the city. A major fire destroyed almost everything in 1507, but thanks to extensive rebuilding we can now enjoy a beautiful cobbled street with merchants houses, speciality shops and small cafes.

### Bishop Bridge for Pulls Ferry

This stop is a great place to hop off and wander along the riverside path to see the famous 15th-century Pulls Ferry or the Cow Tower, built in 1398 to defend the city from the higher ground to the north-east. From here you can also take a short walk up Ketts Hill, named after the leader of the 1549 Kett's Rebellion, to Kett's Heights from where you can get a splendid view right across the city.

